

0

Ë.

G

1

Imagery Date: 12/29/2019 30°22'25.98" N 96°01'46.25" W elev 0 ft eye alt 869 ft 🔘

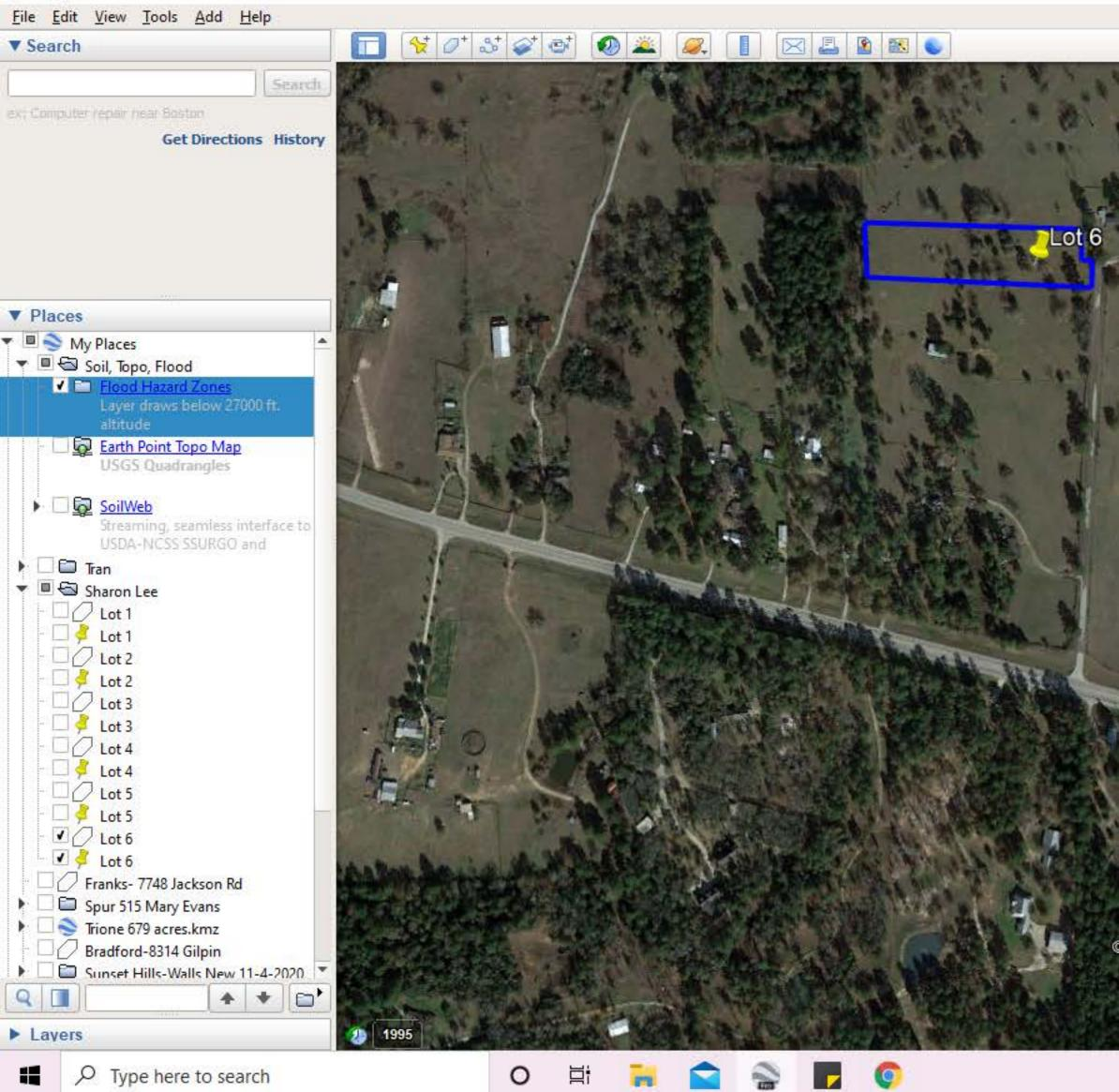
Lot 5





×

Ð



×

Ð

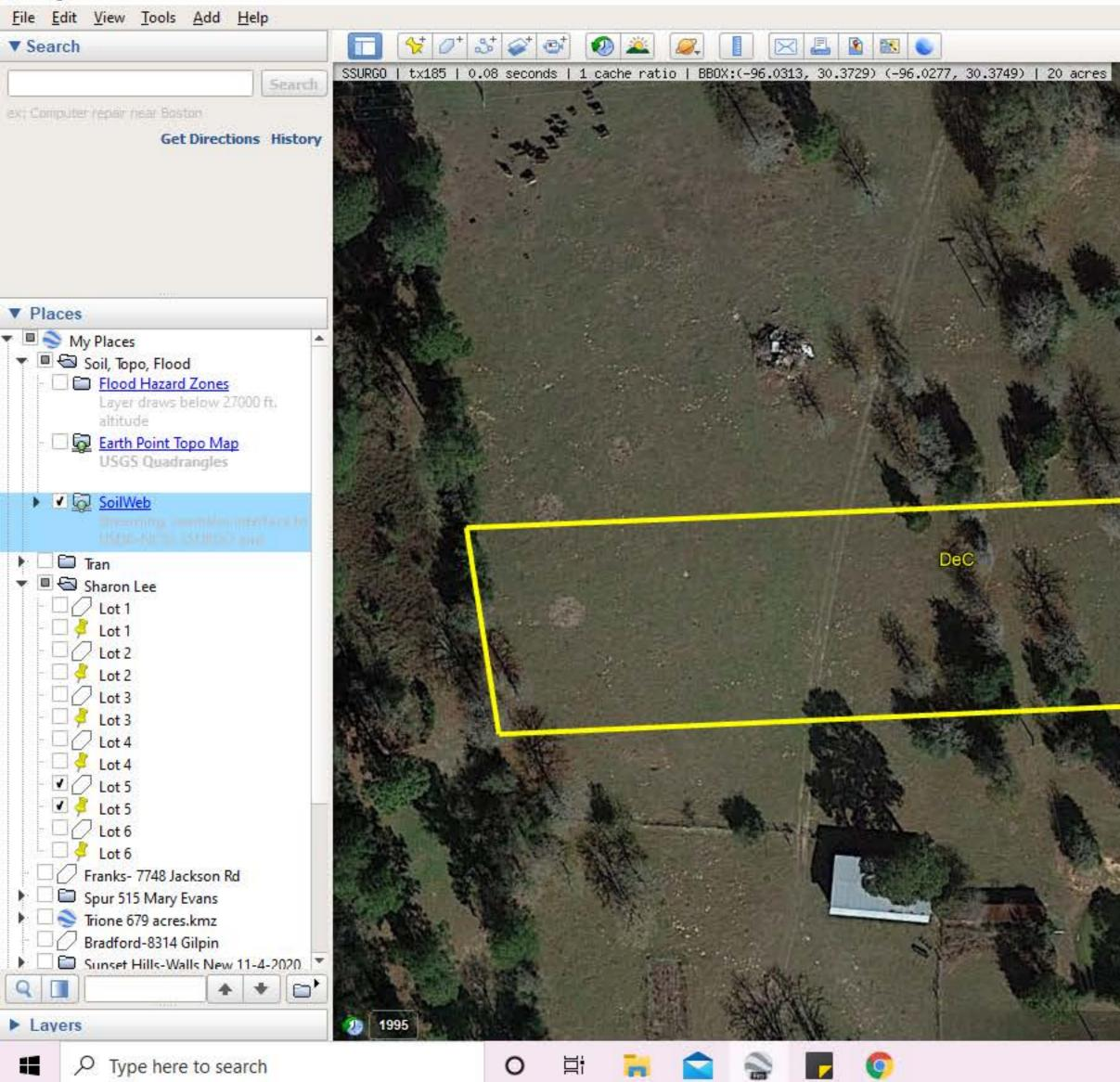


Limit of Study Jurisdictional Boundary

Google Earth

© 2020 Google


Imagery Date: 12/29/2019 30°22'17.57" N 96°01'39.86" W elev 0 ft eye alt 4603 ft 🔾





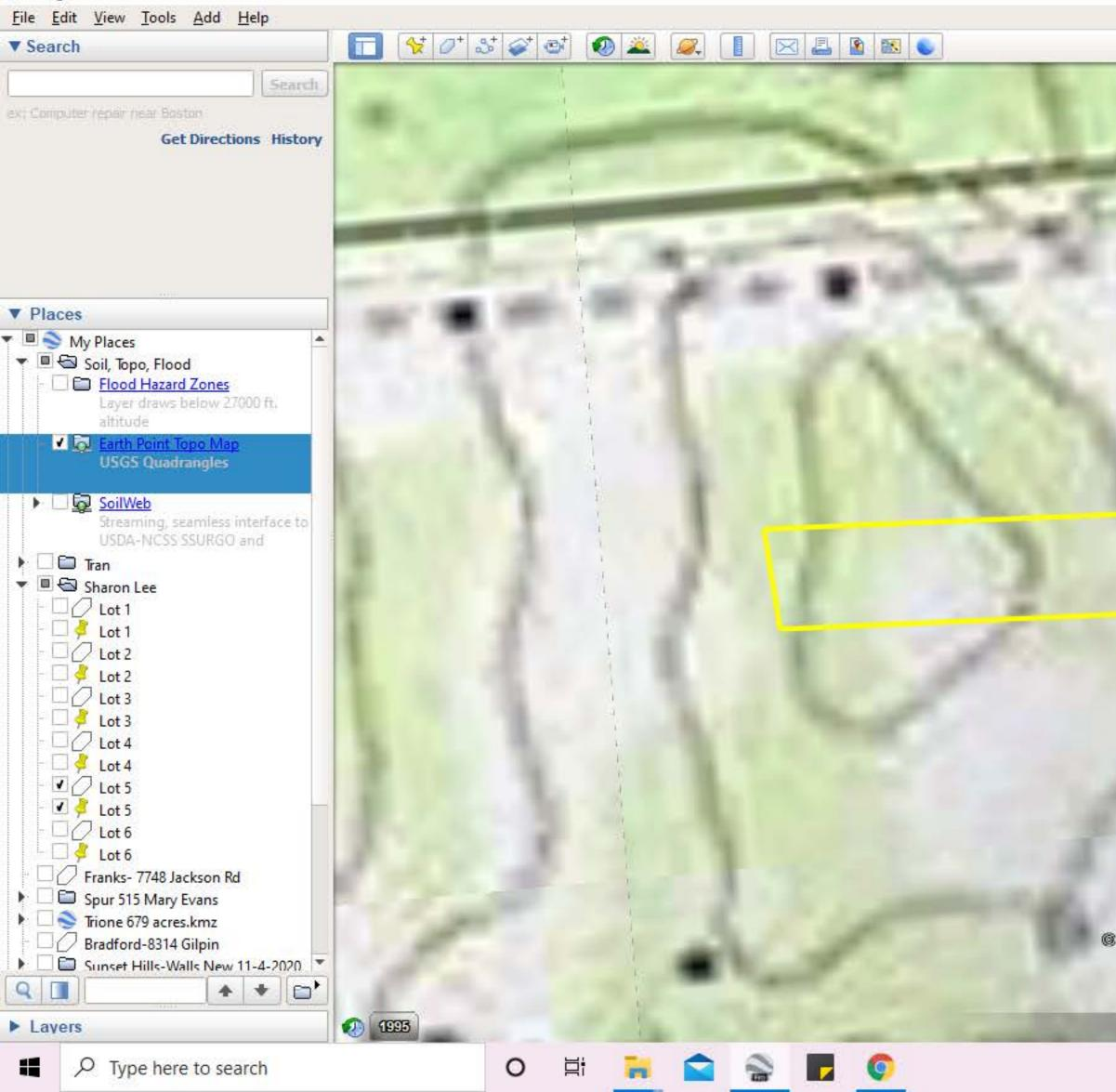
Google Earth

Imagery Date: 12/29/2019 30°22'25.98" N 96°01'46.25" W elev 0 ft eye alt 869 ft 🔘



×

Ð





@ 2020 Google



Imagery Date: 12/29/2019 30°22'25.77" N 96°01'45.42" W elev 0 ft eye alt 1792 ft 🤇

